





GPS IIR-19 (M)



U.S. Air Force Delta Launch Vehicle Programs



GPS IIR-19 (M)



The Delta team is proud to be the launch provider for the Air Force Global Positioning System (GPS) program by delivering replenishment satellites to orbit aboard the Delta II rocket. GPS satellites serve and protect our war fighters by providing navigational assistance for U.S. military operations on land, at sea, and in the air. Civilian users around the world also use and depend on GPS for directional assistance.

GPS IIR-19 (M) is the sixth of the modernized GPS satellites, incorporating various improvements to provide greater accuracy, increased resistance to interference, and enhanced performance for users. It will be launched aboard a Delta II 7925-9.5 vehicle in March 2008 from Space Launch Complex (SLC)17A at Cape Canaveral Air Force Station (CCAFS), FL.

We wish to thank our Delta II team, which consists of the U. S. Air Force, The Aerospace Corporation, ULA, and major suppliers of ULA, for their continued hard work and commitment to mission success. We look forward to continuing our support for the Air Force aboard Delta II launch vehicles.

John Gerlitz Director, USAF/MLV-III Program Delta II ULA Customer Program Office

Lt Col Rodney Houser Program Manager Delta Launch Group Launch & Range Systems Wing



GPS Mission



The Navstar Global Positioning System (GPS) is a constellation of orbiting satellites that provides navigation data to military and civilian users world wide. The system is operated and controlled by the 50th Space Wing, located at Schriever Air Force Base, CO.

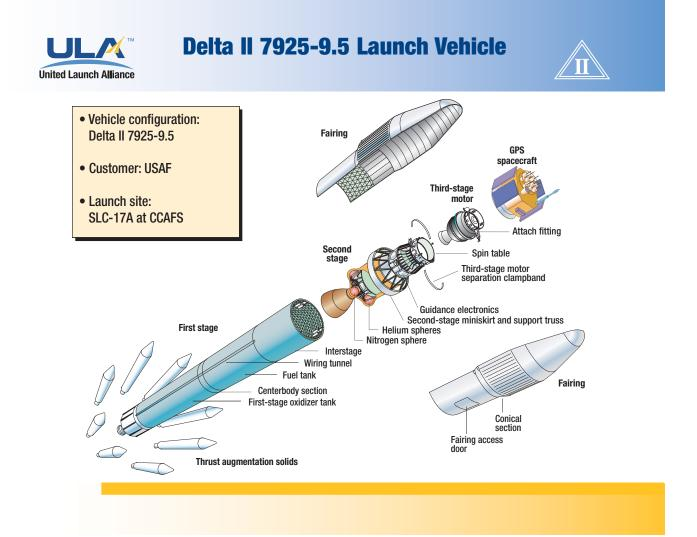
GPS satellites orbit the Earth every 12 hours, emitting continuous navigation signals. With the proper equipment, users can receive these signals to calculate time, location, and velocity. The signals are so accurate that time can be figured to within a millionth of a second, velocity within a fraction of a mile per hour, and location to within 100 feet. Receivers have been developed for use in aircraft, ships, and land vehicles, and also to hand carry.

GPS provides 24-hour navigation services including:

- Extremely accurate, three-dimensional location information (latitude, longitude, and altitude), velocity, and precise time
- · Worldwide common grid that is easily converted to any local grid
- Passive all-weather operations
- Continuous real-time information
- Support to an unlimited number of users and areas
- · Support to civilian users at a slightly less accurate level

The GPS constellation is designed and operated as a 24-satellite system, consisting of six planes with a minimum of four satellites per plane.

The GPS satellites are placed into nearly 11,000-mile circular orbits. While circling the Earth, the systems transmit signals on three different L-band frequencies—the satellites have a 10-year design life.





GPS IIR (M) Spacecraft Mission Requirements



- Transfer orbit criteria (defined at space vehicle separation)
 - Apogee altitude:
 - Perigee altitude:
 - Inclination:
 - Geodetic latitude: (at first apogee)
- Payload weight:
- Transfer orbit injection mode:
- Launch pad:

10,998.00 nmi (integrated) 104.00 nmi 40.00 deg -10.05 deg N

4,540.0 lb (2,059.3 kg) Ascending node SLC-17A

United Launch Alliance	Mission Requirements (Continued)	II
• Spin rate:	55 rpm	
 Second-stage probability of command shutdown (P 	PCS): ≥ 99.7%	
 Free molecular heating ra at fairing separation: 	te ≤ 1 Btu/ft ² -sec (1,135 W/m ²)	



GPS IIR (M) Flight Mode Description



- Delta II 7925-9.5 vehicle configuration
- Launch from CCAFS SLC-17A down flight azimuth of 110 deg
- 6/3 GEM solid motor firing sequence
- · Common boost trajectory utilized for both descending and ascending node injections
- Boost trajectory designed to meet controllability, structural, and environmental constraints while maximizing vehicle performance
- Dogleg maneuver used to increase parking orbit inclination
 - Maneuver split between booster and second-stage flight to meet Range Safety constraints
- Main engine cutoff (MECO) occurs at first-stage propellant depletion; approximately 263 sec after liftoff
- Second stage separates 8 sec after MECO; Stage II ignited 5.5 sec later
- Payload fairing jettisoned when free molecular heating rate is < 0.1 Btu/ft²-sec (1,135 W/m²)
- Second-stage first burn places vehicle in parking orbit at first cuttoff second stage (SEC0-1)
 - Ascending node: 94 x 111 nmi orbit at 37.50 deg inclination



Flight Mode Description (Continued)



- Following SEC0-1, vehicle is reoriented to second-stage restart and third-stage burn attitude
- At end of reorientation maneuver, vehicle is rolled at 1 deg/sec for thermal conditioning
- Following coast period of 51.7 min, second-stage restart occurs at approximately 62.5 min after liftoff over the Guam T/M tracking station
 - Restart burn duration of approximately 42.5 sec
 - At SECO-2, vehicle in 103 x 670 nmi orbit at 37.95 deg inclination
- · Spin-up and separation of third stage follows restart burn cutoff
- Third-stage burn and nutation control system (NCS) blowdown places spacecraft into the desired transfer orbit
- Spacecraft separation occurs approximately 68 min after liftoff; third-stage yo deployed 2 sec after separation to tumble stage and preclude recontact with the spacecraft
- Guam tracking station provides telemetry coverage of second-stage restart through spacecraft separation



Mission Sequence of Events



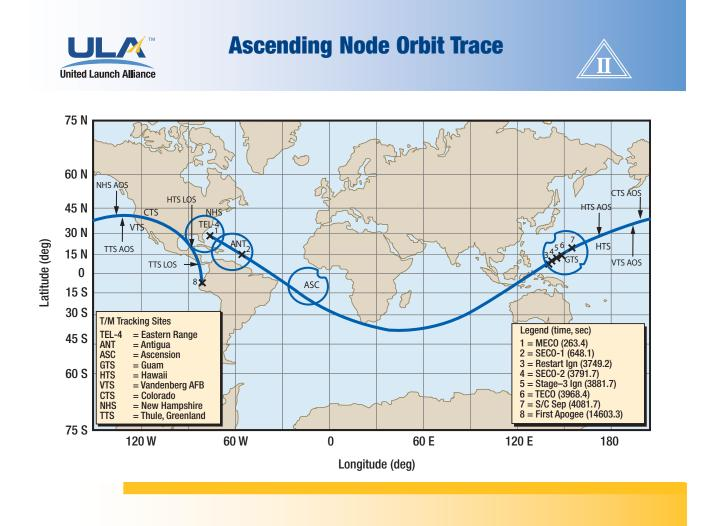
Event	Time (min:sec)
Liftoff	00:00.0
Mach 1	00:32.6
Maximum dynamic pressure	00:49.8
Six solid motors burnout	01:03.1
Three solid motors ignition	01:05.5
Jettison three solid motors	01:06.0
Jettison three solid motors	01:07.0
Three solid motors burnout	02:08.8
Jettison three solid motors	02:11.5
Begin dogleg maneuver – Stage I	02:20.0
End dogleg maneuver – Stage I	02:40.0
MECO	04:23.4
Stage I-II separation	04:31.4
Stage II ignition	04:36.9
Begin dogleg maneuver – Stage II	04:43.0
End dogleg maneuver – Stage II	04:53.0



Mission Sequence of Events (Continued)

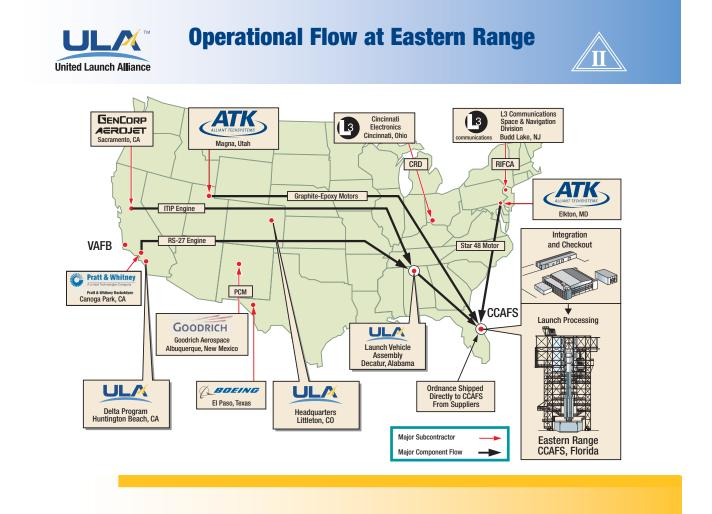


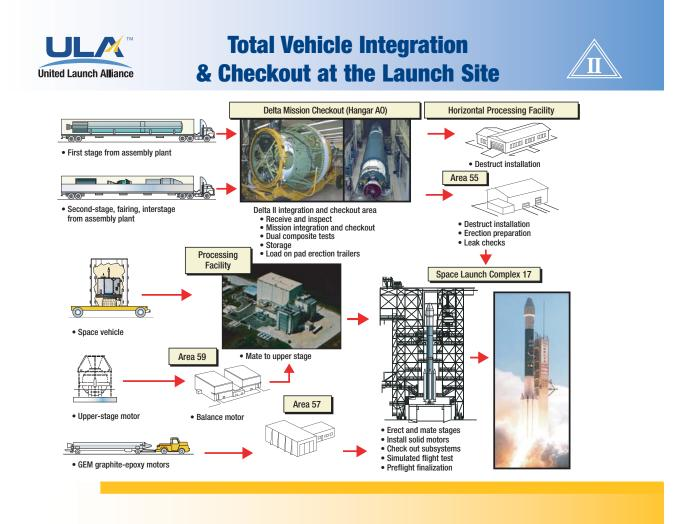
Event	Time (hr:min:sec)
Jettison fairing	00:04:57.0
First cutoff – second stage (SEC0-1)	00:10:48.1
Begin reorientation maneuver	00:12:30.0
End reorientation maneuver	00:17:10.0
Begin coast roll maneuver	00:17:20.0
End coast roll maneuver	00:56:25.0
Restart second stage	01:02:29.2
Second cutoff – second stage (SEC0-2)	01:03:11.7
Fire spin rockets	01:04:01.7
Stage II-III separation	01:04:04.7
Stage III ignition/NCS enable	01:04:41.7
Stage III burnout (TECO)	01:06:08.4
Begin NCS blowdown	01:06:51.7
End NCS blowdown	01:07:44.0
Spacecraft separation	01:08:01.7
Stage III yo deploy	01:08:03.7
First apogee of transfer orbit	04:03:23.3

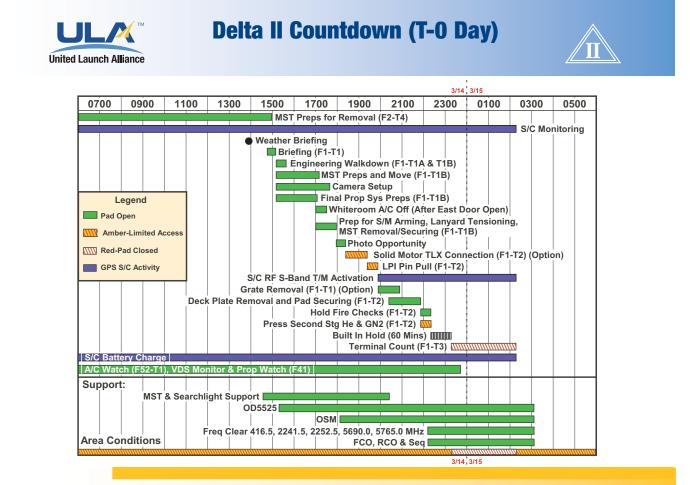




- Second stage depletion burn follows primary mission to safe the stage and lower inclination to minimize casualty probability
- After Stage II-III separation, vehicle is reoriented to second stage depletion burn attitude
- Depletion burn ignition for ascending node trajectory occurs at 1 hr, 46 min, 40 sec over Eastern Range Tel-4 and Antigua tracking stations
 - Nominal duration of 32.0 sec through mono-propellant blowdown
 - At end of nominal depletion burn second stage in a 110 x 661 nmi orbit with an inclination of 32.91 deg









Delta II Terminal Count (T-0 Day)



Local (EDT) 3/14 3/15 01:49 02:05:00 01:24 23:09 23:19 23:29 23:39 23:49 23:59 00:09 00:19 00:29 00:39 00:49 00:59 01:09 01:19 01:44 01:55 02:09:00 T-Minus 50 20 15 15 10 4 40 150 140 130 120 110 100 90 80 70 60 40 30 Terminal Countdown Initiation & Briefing (50 Minutes into Hold) 20 10 Min Min Personnel Not Involved In Terminal Count Clear Cx-17 (Sound Warning Horn) 00 00 OSM Clear Blast Danger Area Sec Sec First Stage He & N2 Press Γ Second Stage He, Tank Press Built Built Guidance System Turn On In In 60 First Stage Fueling Hold Hold Min C-Band Beacon Checks At At Built T-15 T-4 Weather Briefing In Min Min LOX Loading Hold Command Carrier On At T-150 Command Receiver Checks Auto Slews Slew Evaluations Spacecraft Internal @ L-26 Top Off He & N2 Launch Window Pressurize Fuel Tank Open Close 02:09:00 02:23:00 Arm Spacecraft S&A Local Status Checks UTC 06:09:00 06:23:00 Arm Destruct S&A Arm Third Stage S&A 14 Minute Window Spacecraft Launch Ready (L-3) Launch 03:09 03:19 03:29 03:39 03:49 03:59 04:09 04:19 04:29 04:39 04:49 04:59 05:09 05:19 05:44 05:55 06:09:00 05:24 05:49 06:05:00 UTC









Copyright © 2008 United Launch Alliance, LLC. All Rights Reserved.

United Launch Alliance • P.O. Box 277005 Littleton, CO 80127-7005 • (720) 922-7100 • www.ulalaunch.com